

Provides a complete line of professional, cutting edge technology services. We currently serve companies in five western states; Utah, Idaho, Wyoming, Colorado, Arizona and Nevada.

Our line of professional services includes:

VII	3Xpert°//	0.000	0	0
3. Trim			0	0
-	< "C	1	66	1
)-())"	1 Co	50
100	ur ur de	10 HP	0	0
245 869	a Lances		0	
Charmel A	Cha	nnel B Nurl 🏲		
Ampitude Channel A	(mild) Phase (*)	176	11	
Channel B	0.155	173		
894	3367 rpm	_		

Vibration Data Analysis



Hydrostatic Testing





PRV Certification



Our services also includes:



Thermal Imaging

Valve Greasing



Pump Jack Servicing





Introducing Ground Penetrating Radar "GPR"

What are the Benefits of Ground Penetrating Radar (GPR)

Non-Destructive: Frequency waves inflict absolutely no damage on the subsurface, environment or surrounding people.

Disturbance-Free: Makes little noise and doesn't bother surrounding people during use.

Easily Deployed: Multiple size options that are user friendly, so it can be stored, moved and utilized almost anywhere with few limitations.

Upgrade To Previous Methods: Similar to having a test trench or boring along the whole length of the project without the unnecessary digging.

Eliminates Waste: Points out areas to test pit or sample bore rather than using the SWAG method, minimizing useless or misleading data.



A Quantum Leap in Field Maneuverability



A Quantum Leap in Data Acquisition

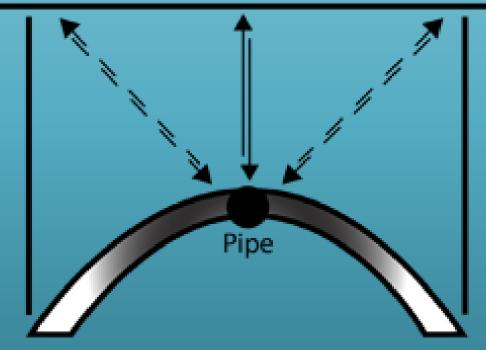


Stepped Ultra Wideband Pulses combine the advantages of pulse radar and stepped frequency radar to offer unsurpassed resolution & depth.

New Direct RF sampling technology creates clearer, easier to understand images than previously possible with older radar technologies. All these technologies work transparently behind the scenes

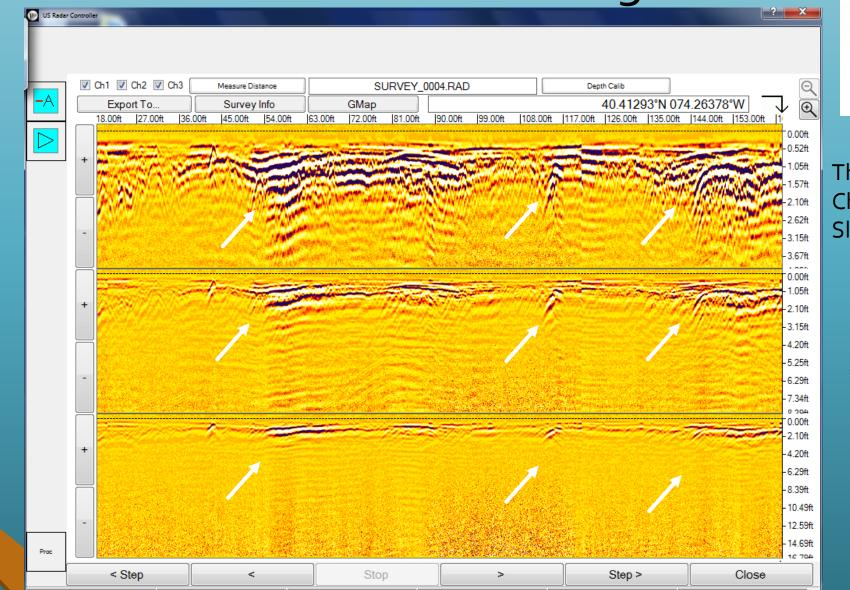








A Quantum Leap In Detecting the Slightest Clue to the Existence of a Target



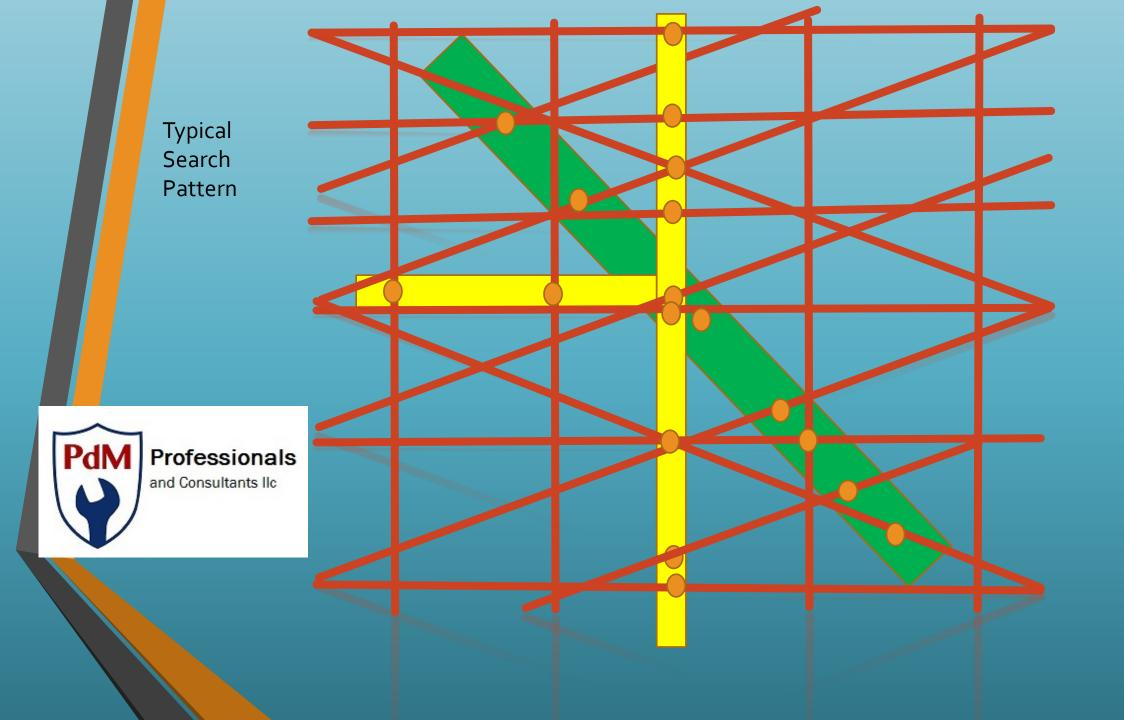
The High Frequency Channel Picks Up the Slightest Disturbance

Professionals and Consultants IIc

Leading the Operator to Potential Targets Throughout the Depth

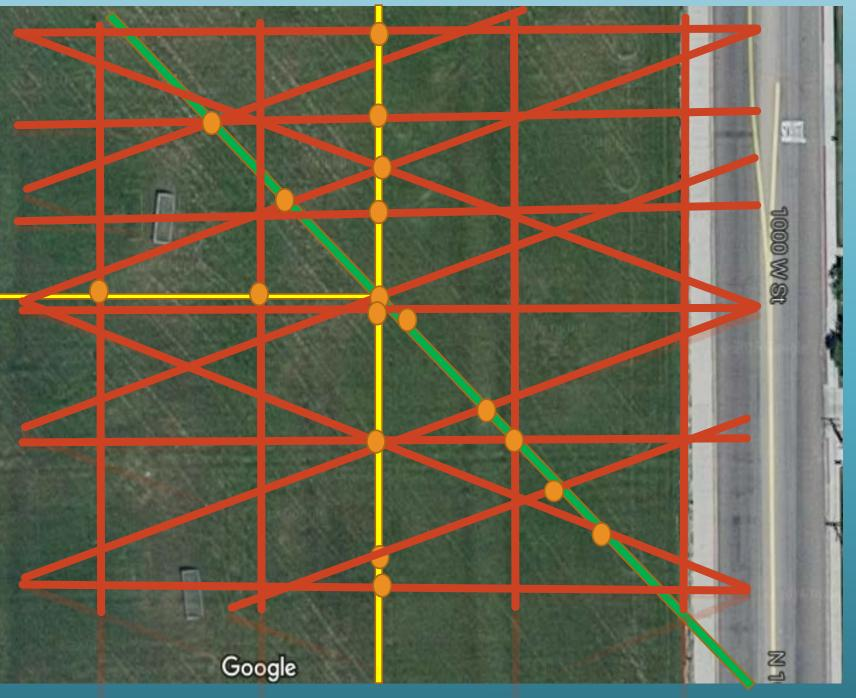
Once a Potential Target Has Been Realized

US Rec	ar Controlle	er i i i i i i i i i i i i i i i i i i i								? ×	
		Ch1 📝 Ch2 📝 Ch3	Measure Dis	tance	SURVEY	_0028.RAD		Depth Calib	Show Intervals	Q	
		Export To	Survey	Info	GMap				No GPS Data	$\neg \overline{\mathbf{Q}}$	
	-									0.00ft -0.64ft -1.28ft -1.93ft -2.57ft -3.21ft -3.85ft -4.50ft -1.28ft -2.57ft	We Can Start to "Zero In"
							Ľ.	Ex		2-3.85ft -5.14ft	
	-						2			- 6.42ft - 7.71ft - 8.99ft 10.28ft 0.00ft	Professionals
	+						×			-2.57ft -5.14ft -7.71ft -10.28ft	and Consultants IIc
Proc] [0				- 			- 12.85ft - 15.42ft - 17.99ft - 20.56ft	
		< Step	<		Stop	>		Step >	Clos	e	
	Scan (1089	0 Scans/Sec		Idle	SHAFT		Gain: 6 dB, 12 dB, 21 dB	Overflow: n/	•:	

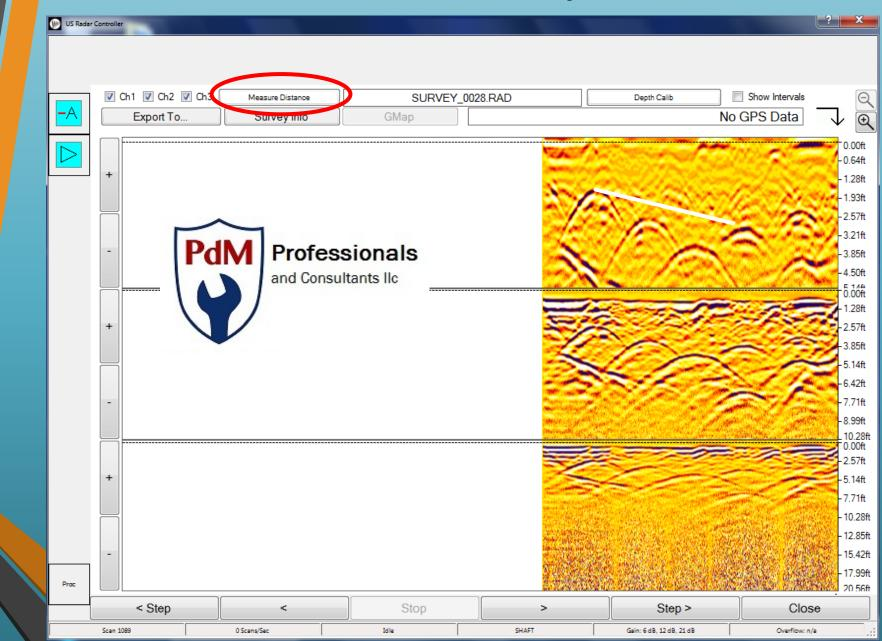




Typical Search Pattern can be integrated with google earth and show GPS locations of under ground utilities



Great tools In Acquisition Mode



The Quantum Imager

Alamana





hanne and